





Meteorological Service of Canada OGC Implementation Update



WORKING TOGETHER TO BUILD THE FOUNDATION FOR SCIENCE. PRODUCTS AND SERVICES

Tom Kralidis Meteorological Service of Canada 5th Workshop on the use of GIS/OGC standards in meteorology Offenbach, Germany 29 October 2014

Overview

- Data Quality Dashboard
- GeoMet WMS
- WIS DCPC update
- WOUDC Renewal (WMO GAW)





Overview

- testing of standards and open source software in meeting MSC requirements
 - real time
 - high volumes
 - effective and efficient data access
 - variety of clients and partners
 - extensible systems
 - highly reliable / recoverable systems
 - high volumes of storage
 - traceable data
 - usability and interoperability.

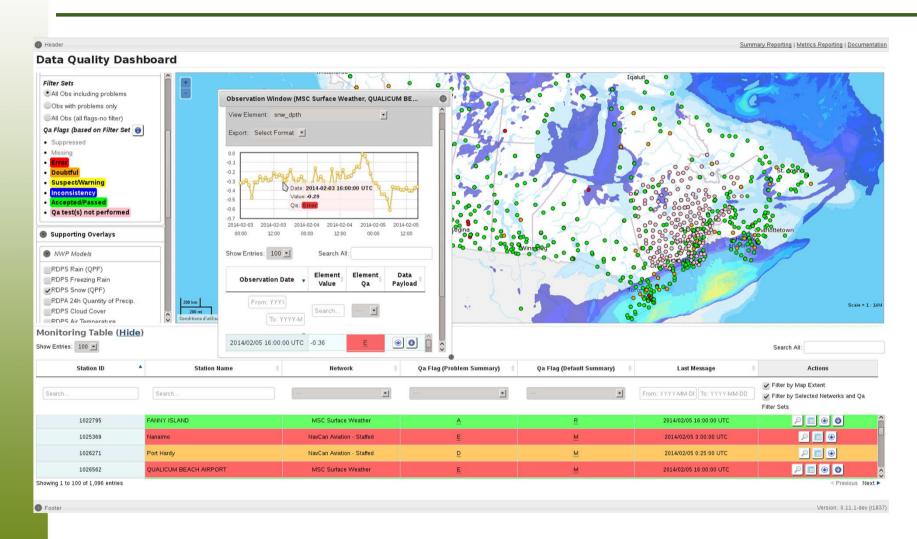




- Display in a user-friendly map-based interface the state of weather monitoring networks under the responsibility of MSC
- Enable the 24/7 National Data Quality Assurance Desk (aka National Monitoring Desk) operators to monitor weather monitoring networks for warnings and outages
- Support weather monitoring networks managers and field inspectors teams across the country to easily access information on warnings and outages

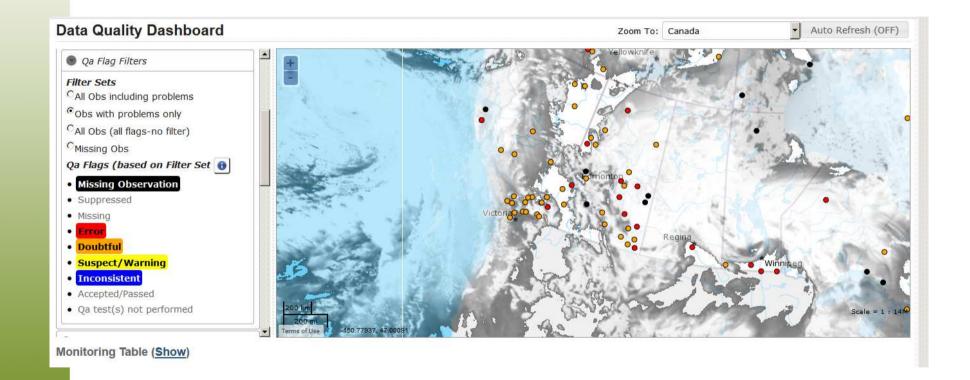






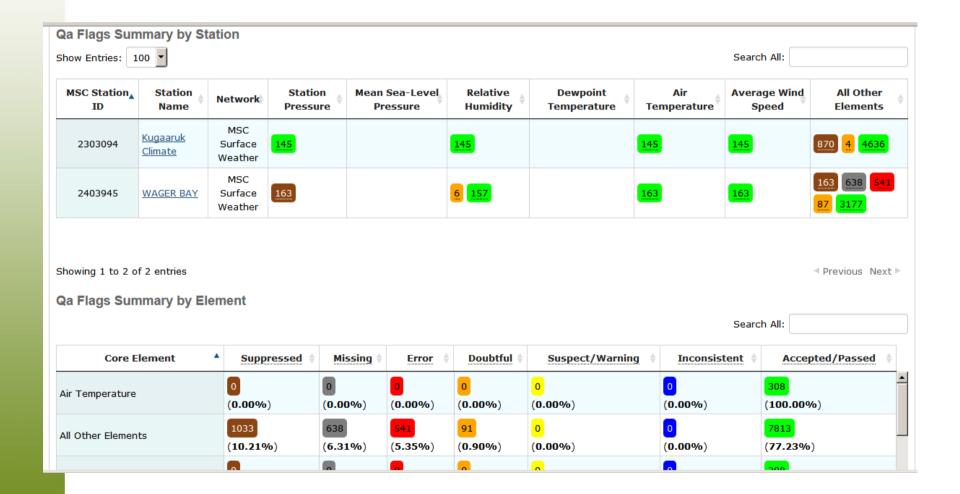














Canada



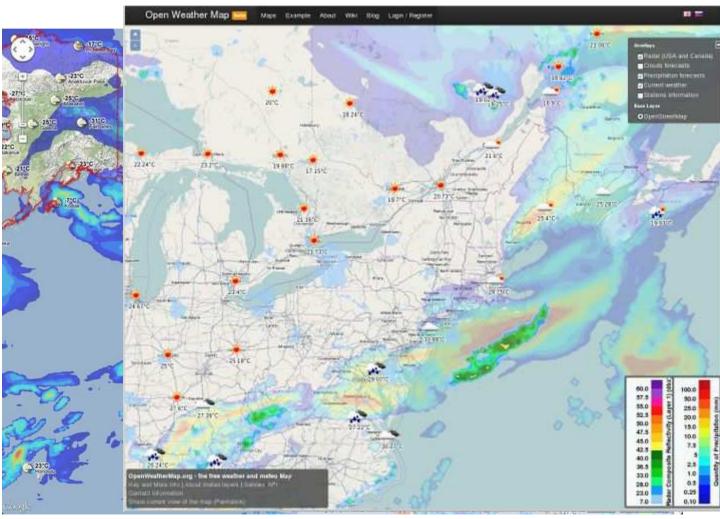
GeoMet

- Public NWP and Radar WMS
- Radar, NWP models, and more
- Endpoint: http://geo.weather.gc.ca/geomet/[?lang=E|F]
- Docs: http://www.ec.gc.ca/meteo-weather/default.asp?lang=En&n=C0D9B3D8-1
- Launched July 2013
- 100K maps per weekday





GeoMet







WIS DCPC update

- Certified May 2013
- Upgraded to WMO Core Metadata Profile 1.3 as part of GISC testing w/ NOAA (fall 2013)
 - Some GISCs only support 1.2, some only 1.3, some both
 - Differences are not minor
 - Temporal dates as YYYY indexing issue in OpenWIS (SOLR)
 - Since fixed
- Test Suite created and published to GitHub
 - https://github.com/OGCMetOceanDWG/wmo-cmp-ts
 - Comments, bugs and contributions/help welcome!





WOUDC Renewal (WMO GAW)

- Meeting Government of Canada / WCAG Accessibility and Usability Directives / Policies
- Enhance access to Ozone and UV data and metadata
- Streamline data centre processing workflow
- Support international standards (OGC/ISO) for discovery, access and visualization
- Modernize technology footprint
- Reduce operational level of effort
- Address gaps identified in ET-WDC audit





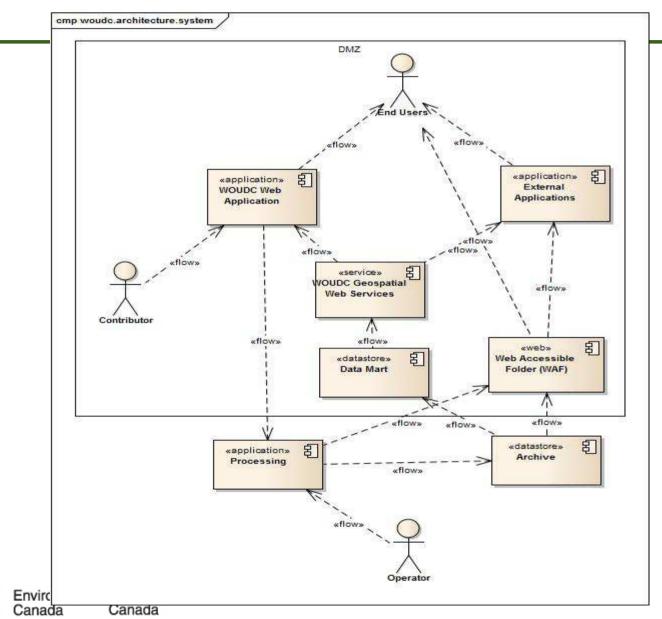
WOUDC User Engagement

- New methods, long-time existing user base
- Surveys / questionnaires
- Focus groups
- Beta releases
- Highly valuable
- Iterative





System Overview: Architecture





Beta Launch (http://beta.woudc.org)

Data → Contributors → Resources → About →

WOUDC - Home

Discover, Visualize and Access a Global Archive of Ground-based Ozone and UV Radiation Data

Over 50 years of ozone and UV radiation data measured by instruments located on ground-based, shipborne or airborne platforms.

Learn More



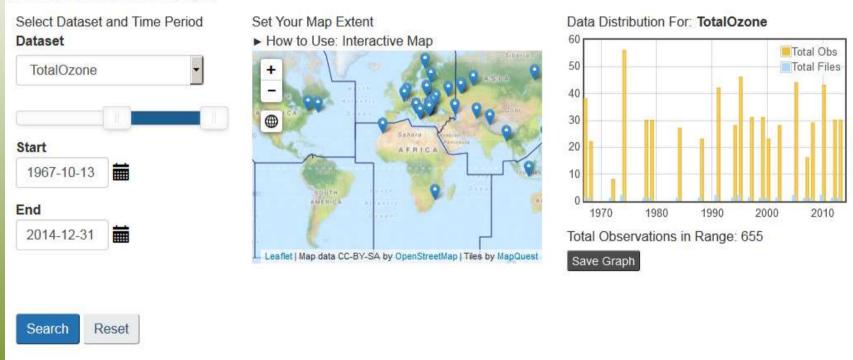






WOUDC Data Search / Download

To search and download data, select the dataset and observation time period. Optionally, draw your map extent of interest and then hit search. All for that time period will be displayed.

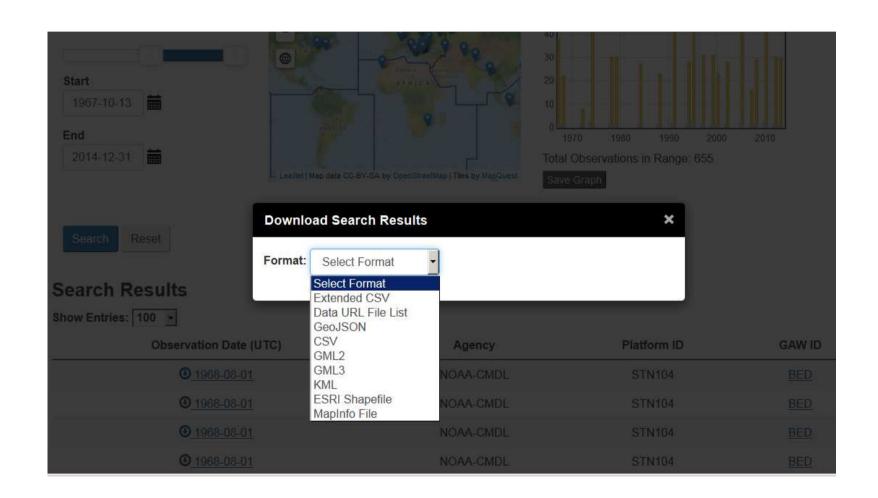




Canada



WOUDC Data Search / Download







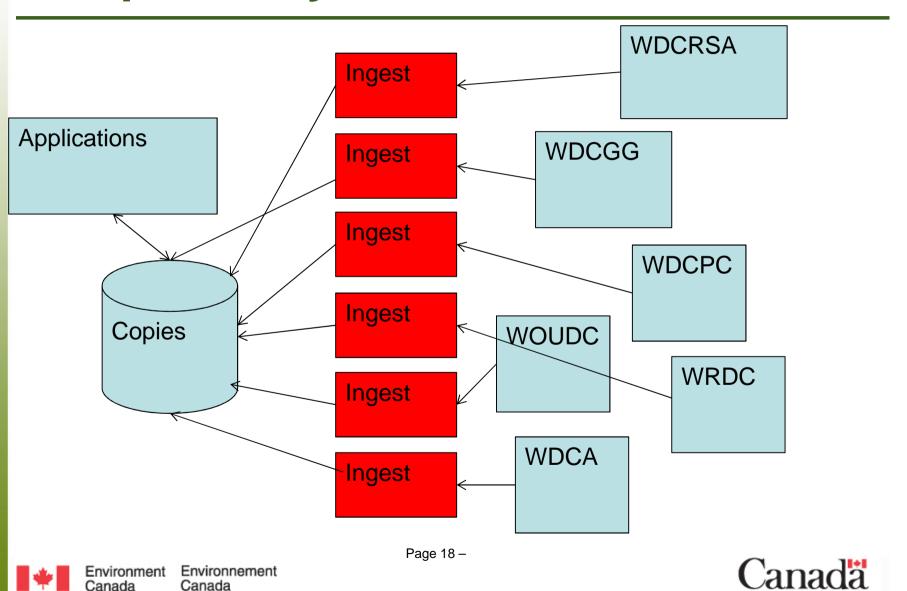
WOUDC Data Services / Standards

- Based on OGC / ISO
 - Government of Canada policy (WMS, ISO)
- Data Services Platform
 - Observations
 - WMS, WFS, SOS (MapServer)
 - Metadata
 - CSW, SRU, OAI-PMH (pycsw)
 - WMO Core Metadata Profile
 - Data
 - OGC O&M
 - WOUDC Extended CSV
 - 100s more, dynamically generated

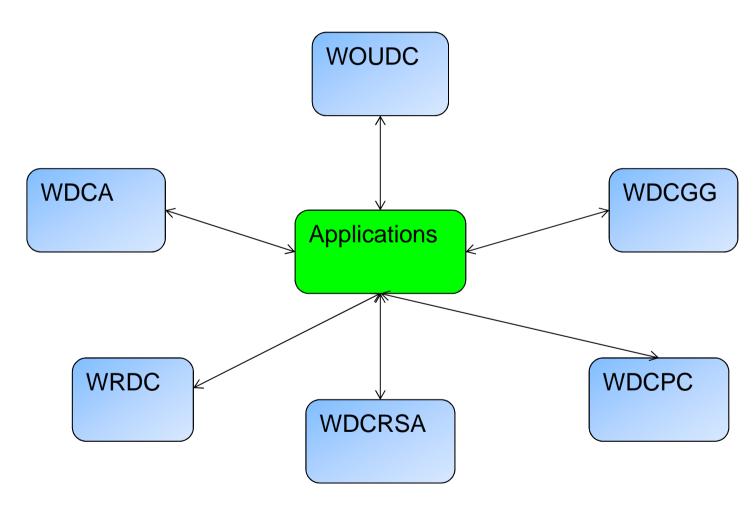




Interoperability: From This



Interoperability: To This





Canada





Bonus by-product: WMO Regional Associations GeoJSON

- WMO Global Atmospheric Watch (GAW)
- World Ozone and Ultraviolet Radiation Data Centre (WOUDC)
- Data Centre Renewal
- Context layer used for visualizing Data Centre assets
- Future work: make available as WMS/WFS
 - https://github.com/OGCMetOceanDWG/wmo-ra





Bonus by-product: WMO Regional Associations GeoJSON

Station List

The WOUDC data archive can be sorted by station. To find out the identifying number of a particular station, select the metadata link on the WOUDC websit and then the region that you are interested in. All available stations and their numbers for that region will then be displayed.

► How to Use: Interactive Map



► How to Use: Interactive Table Show / Hide Extra Columns

Date From	Date To	GAW ID	WOUDC Station ID	Station Name
1963-03-23 UTC	2005-12-01 UTC	COG	068	Belsk
1963-12-02 UTC	1963-12-02 UTC	MLH	097	Magny-Les-Hameaux





Perspectives

- Shared IT / deployment environment
- WFS + GeoJSON for inter-application workflow
- Reproducible workflow is paramount
 - Continuous integration!
- Stabilizing production costs





Conclusion

Thank you!

tom.kralidis@ec.gc.ca

http://woudc.org

http://beta.woudc.org

https://github.com/OGCMetOceanDWG

http://www.ec.gc.ca/meteo-

weather/default.asp?lang=En&n=C0D9B3D8-1



