

The point of view of policy makers. A proposal for a urban Planning Markup Language (in short PML)

Dr Giuseppe Conti Trilogis March 2015



Urban planning



 Currents standards essentially focus on "buildings" (BIM/ CityGML LoD 3+) or "urban representation" (e.g. CityGML).





Urban planning



 No standard focus on modelling the planning laws.

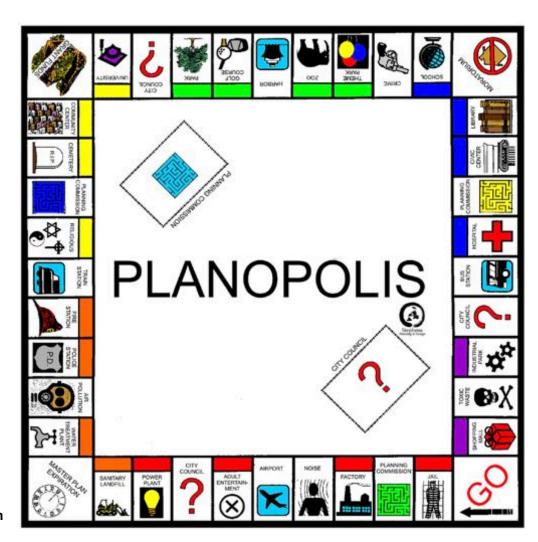
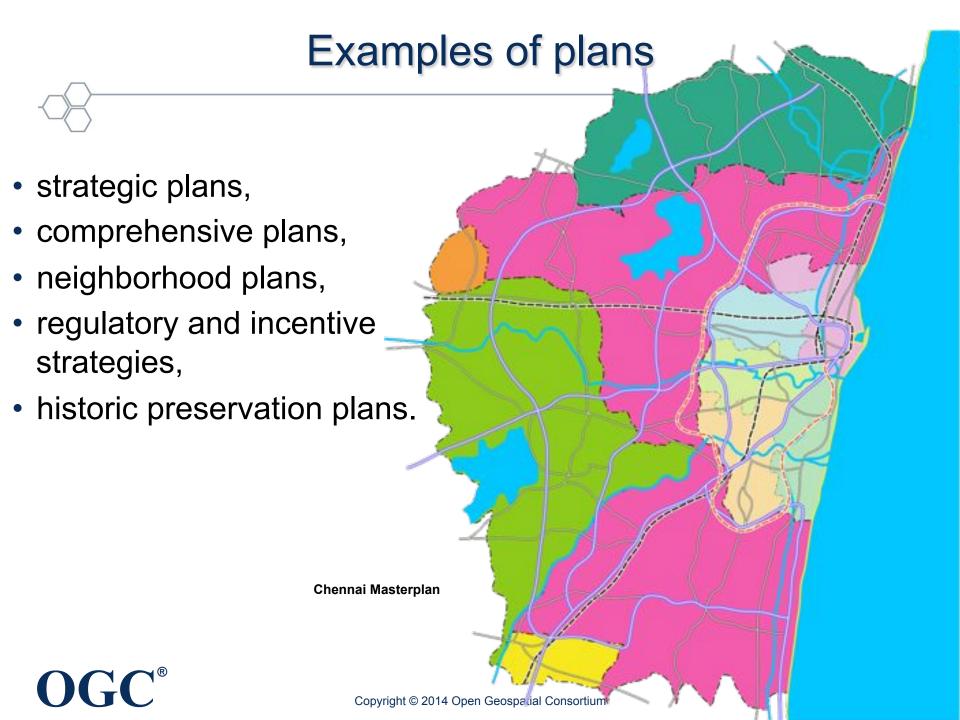


Image courtesy of :Stephens Planning & Design





Advantages – an example



- Let us assume we had Planning Mark-up Language (PML)
- The existing urban law (i.e. the urban plan) changes, allowing to build (only in few areas of the city with specific requirements) extra floors.





Advantages – an example



 A UrbanLawML-compliant software could "load" the new XML file and simulate the effect over the city, for instance creating a new CityGML model of the city (with taller buildings wherever appropriate).



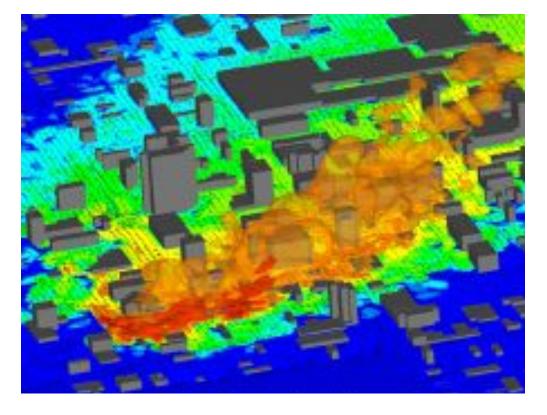


Advantages – an example



 This new model could be used to simulate environmental impact (e.g. in terms of solar potential, urban ventilation, troffic flow etc.)

traffic flow etc.)







Thank you!

Giuseppe Conti Trilogis March 2015



